Lower Murrumbidgee groundwater sources - 2021



## Lower Murrumbidgee groundwater sources

#### Introduction

This report is a summary of water accounts, volume pumped and groundwater levels for the Lower Murrumbidgee Shallow and Lower Murrumbidgee Deep groundwater sources (collectively known as the Lower Murrumbidgee groundwater sources) for the period 1 July 2020 to 30 June 2021. It will be updated regularly.

For detailed information of the hydrogeology, management and past long-term water level behaviour of this water source refer to the Groundwater Resource Description Report for the Murrumbidgee Alluvial Groundwater Sources:

www.industry.nsw.gov.au/\_\_data/assets/pdf\_file/0017/313127/appendix-a-murrumbidgee-alluvium-wrp-groundwater-resource-description.pdf

## **Description**

The Lower Murrumbidgee groundwater sources are located within the Murrumbidgee River catchment between the towns of Narrandera, Booligal, Balranald and Jerilderie (**Figure 1**). These are made up of Cenozoic alluvial sediments.

There are two separate groundwater sources:

- The Lower Murrumbidgee Shallow Groundwater Source consists of yellow and brown poorly sorted gravel, sand and clay deposits of the Shepparton Formation. The groundwater source extends to a depth of 40 metres, or the bottom of the Shepparton Formation, whichever is the deeper.
- The Lower Murrumbidgee Deep Groundwater Source consists of gravel, sand and clay deposits of the Calivil Formation and Renmark Group greater than 40 metres down to its base.

## Water resource management

### Water sharing plan

The Lower Murrumbidgee groundwater sources are managed by the rules defined in the Water Sharing Plan for the Murrumbidgee Alluvial Groundwater Sources 2020.

This water sharing plan is available for viewing on the Department of Planning Industry and Environment website at: www.industry.nsw.gov.au/water/plans-programs/water-sharing-plans/status/murrumbidgee-region

### Basic rights

Basic landholder rights are available in this groundwater source for domestic and stock watering requirements. While landholders don't need an access licence to take water for domestic and stock purposes from groundwater below their property, the bore must be authorised by WaterNSW.

The volumes of water set aside in the water sharing plan for basic landholder rights for Lower Murrumbidgee Shallow Groundwater Source and Lower Murrumbidgee Deep Groundwater Source are 10,875 and 3,625 megalitres (ML) respectively.

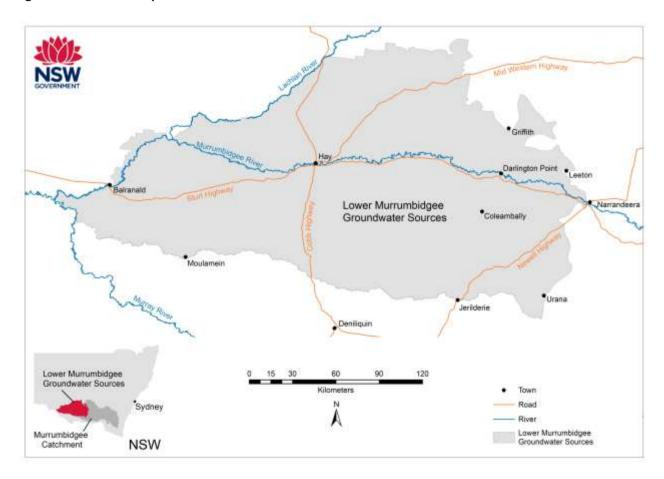


Lower Murrumbidgee groundwater sources - 2021

An approval holder is responsible for monitoring water quality from the bore to ensure it is suitable for its intended purpose for the duration of the approval. Inherent water quality and land use activities may make the water in some areas unsuitable for use.

Water from the groundwater sources should not be used without first being tested and, if necessary, appropriately treated to ensure it is fit for purpose. Such testing and treatment are the responsibility of the water user.

Figure 1: Location map



Lower Murrumbidgee groundwater sources - 2021



#### Groundwater access licences

Groundwater access licence share components for 2020 - 2021 are presented in Table 1.

Table 1: Lower Murrumbidgee groundwater sources share component 30 June 2021

	Lower Murrumbidgee Deep Groundwater Source		Lower Murrumbidgee Shallow Groundwater Source	
Access Licence Category	No. of Licences	Total Volume (ML)	No. of Licences	Total Volume (ML)
Local Water Utility <sup>1</sup>	3	2,210		
Aquifer <sup>2</sup>	390	272,825	30	5,201
Aquifer (Community & Education) <sup>1</sup>	2	23		
Aquifer (Town Water Supply) <sup>1</sup>	1	20		
Domestic and Stock (Stock) <sup>1</sup>	1	324		

<sup>&</sup>lt;sup>1</sup>Megalitres/year (ML)

#### **Extraction limit**

All groundwater sharing plans have rules to manage extraction in a water source to the long-term average annual extraction limit.

The extraction limits for these water sources are defined in the water sharing plan and listed in **Table 2**.

Table 2: Extraction Limit for Lower Murrumbidgee groundwater sources

Water Source	Extraction limit (ML/year)
Lower Murrumbidgee Shallow	26,875
Lower Murrumbidgee Deep	273,625

Extraction in the Lower Murrumbidgee groundwater sources is not compliant if the **5 years** average annual extraction (the assessment period) is more than **105%** of the extraction limit (the compliance trigger). If average extraction exceeds the compliance trigger, then the available water determination made for aquifer access licences for the following water year, may be reduced by an amount that would return subsequent total water extraction to the extraction limit.

Information on tracking groundwater extraction against extraction limit for the groundwater source, including the likelihood of compliance being triggered in the current water, year can be found at: www.industry.nsw.gov.au/water/allocations-availability/tracking-groundwater

For each inland groundwater source, the dashboard shows for the current water year:

- Volume that if extracted will reach the compliance trigger (in ML, calculated annually).
- Volume remaining to be extracted before reaching the compliance trigger (in ML, calculated throughout the year).
- The likelihood that access to groundwater may be reduced in the next water year.

<sup>&</sup>lt;sup>2</sup> Megalitres per unit share





Note: the information on the dashboard is limited by the extraction data available at the time.

#### Available water

Total water availability in a water year is controlled by the available water determinations credited to an access licence account and the carryover rules that dictate the allowable volume to be brought forward from one year to the next.

Total available water for use is controlled by the annual account usage limits, which define the maximum volume of allocated water that can be taken in that water year. The rules and limits that are applicable to the Lower Murrumbidgee groundwater sources are provided in **Table 3**.

Table 3: Lower Murrumbidgee groundwater sources access licence account rules

Access Licence Category	Carryover Limit	Annual Use Limit	Maximum AWD
Local Water Utility	0%	100%	100%
Domestic and Stock (Stock)	0%	100%	100%
Aquifer	2 ML/share	2 ML/share	1 ML/share
Aquifer (Community & Education)	0%	100%	100%
Aquifer (Town Water Supply)	0%	100%	100%

The maximum amount of water that can be debited from an aquifer access licence account in a water year can't exceed 2 ML per unit share component (annual use limit), plus any allocation transferred in (temporary trade), minus any allocation transferred out. This means that metered extraction plus transfers out can't exceed 200% of the of share component, unless water is transferred in.

Total account water is displayed in **Figures 2** and **3** for the two groundwater sources showing the proportion available for use and what is not available for use in a year. Total yearly extraction is also displayed. Note: all access licence categories have been combined in **Figures 2** and **3**.

An available water determination (AWD) of 0.65 ML/share was made for aquifer access licences in the Lower Murrumbidgee Deep Groundwater Source for 2020-21 water year. The was no reduction in AWD for licences in the Lower Murrumbidgee Shallow Groundwater Source.

The access licence account information for the Lower Murrumbidgee groundwater sources on 1 July 2021 is summarised in **Table 4**.

**Table 4: Access licence account information** 

	Lower Murrumbidgee Deep Groundwater Source	Lower Murrumbidgee Shallow Groundwater Source
Carryover In (ML)	229,257	8,354
Available water determination (ML)	275,402	5,201
Total water in account (ML)	504,659	13,555
Water available for use (ML)	374,947	9,799

Lower Murrumbidgee groundwater sources - 2021



Figure 2: Account water availability and usage summary for Lower Murrumbidgee Deep Groundwater Source

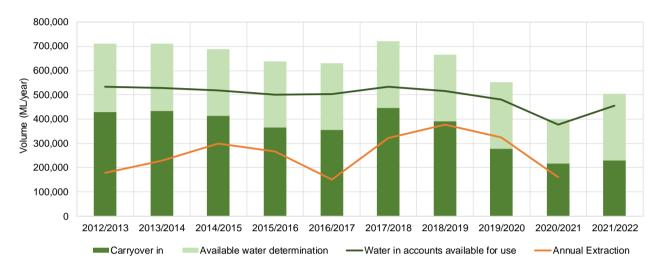
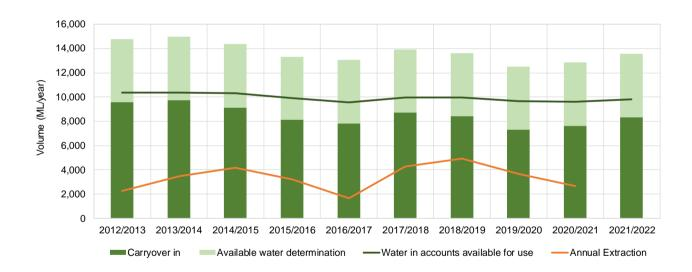


Figure 3: Account water availability and usage summary for Lower Murrumbidgee Shallow Groundwater Source



## Groundwater trading

Trades are permitted within, but not between Lower Murrumbidgee and any other groundwater sources.

#### Local management areas

In 2007 an area between Hay, Coleambally and Griffith was identified as an area of concern, due to cumulative impacts from groundwater extractions on the aquifer and other groundwater users.

The identification of this area of concern lead to two trade management areas being established to assist in the management extractions at a local level.





The following rules apply:

- Trade permitted within and out of Local Management Area 1.
- Trade permitted within and out of Local Management Area 2.
- Cannot trade from Local Management Area 2 to Local Management Area 1.
- · Cannot trade into the Local Management Areas.

The local management areas in the Lower Murrumbidgee Deep Groundwater Source are shown in **Figure 4**.

Bernald

Area 1

Durington Point

Leston

Area 2

Coleambelly

Local Management Area 2

Murrumbidgee

Groundwater Sources

NSW

Murrumbidgee

Catchment

NSW

Figure 4: Lower Murrumbidgee groundwater sources management areas

#### Allocation assignments (temporary trade)

Trading statistics for the Lower Murrumbidgee Deep Groundwater Source are illustrated in **Figure 5**, excludes trades for less than \$1 per megalitre. The average value paid per megalitre in 2020-21 was \$94.83, while the maximum value was \$250 per megalitre.

Trade in the Lower Murrumbidgee Shallow Groundwater Source has been minimal since the commencement of the plan.

Further information on water licences, approvals, water trade and water dealings and other matters related to water entitlements in NSW can be found on the NSW Water Register at: waterregister.waternsw.com.au/water-register-frame





Figure 5: Lower Murrumbidgee Deep Groundwater Source temporary trade statistics



Table 5: Lower Murrumbidgee Shallow Groundwater Source temporary trade statistics

Year	Number of Trades	Total Volume Traded (ML)	Total Trade Value (\$)	Average Price per ML (\$)
2017-18	2	550	22,200	38
2018-19	1	2	100	50
2019-20	1	5	750	150
2020-21	1	5	250	50

#### **Bores**

There are approximately 1,390 and 1,240 registered bores across the Lower Murrumbidgee Deep and Lower Murrumbidgee Shallow groundwater sources respectively (**Figure 6** and **7**). The majority of these bores are used for stock and domestic purposes (Basic Landholder Rights). There is also significant use of groundwater for irrigation (**Table 3**).

Bores constructed in the deeper more productive aquifers (Lower Murrumbidgee Deep) can yield up to 6,600 ML/year, while most production bores produce supply in the range of 1,000 ML/year (**Figure 8** and **Figure 9**).



Lower Murrumbidgee groundwater sources - 2021

Table 6: Approximate number of licensed bores in Lower Murrumbidgee groundwater sources (at June 2021)

Groundwater Source	Registered Bore Purpose			
	Basic Landholder Rights	Production	Local Water Utility	
Lower Murrumbidgee Deep	846	484	9	
Lower Murrumbidgee Shallow	1199	39	0	

## Water level monitoring

WaterNSW monitors groundwater levels at 264 monitoring bores at 152 sites in the Lower Murrumbidgee groundwater sources (**Figure 10**). At most monitoring sites there are two or more pipes monitoring different depths. The depth monitored by each pipe reflects the depth where the casing is slotted to allow groundwater entry into the pipe.

A hydrograph is a plot of groundwater level or pressure from a monitoring bore over time. A representative sample of hydrographs from monitoring bores have been selected and are presented in **Figures 11** to **23**.

Data for the monitored bores, as well as private bore information, can be obtained from the WaterNSW real time data portal (realtimedata.waternsw.com.au/). Data is also available for 38 of the groundwater monitoring sites in real-time via telemetry.

You can also request information via: Customer.Helpdesk@waternsw.com.au





Figure 6: Lower Murrumbidgee Deep Groundwater Source registered bores

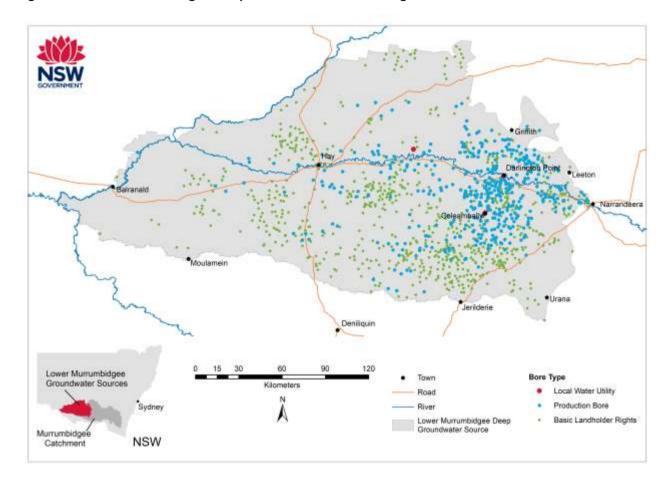






Figure 7: Lower Murrumbidgee Shallow Groundwater Source registered bores

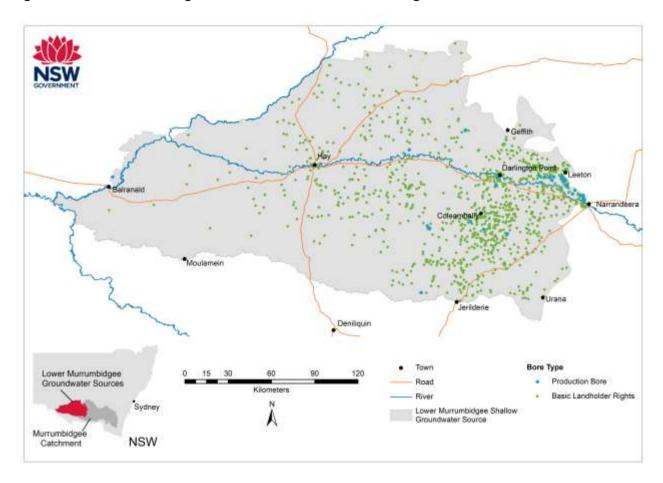






Figure 8: Lower Murrumbidgee Deep Groundwater Source water supply bores and distribution of extraction

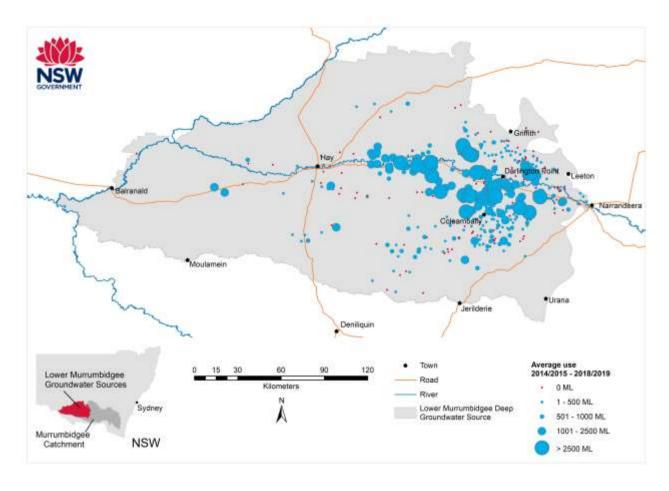
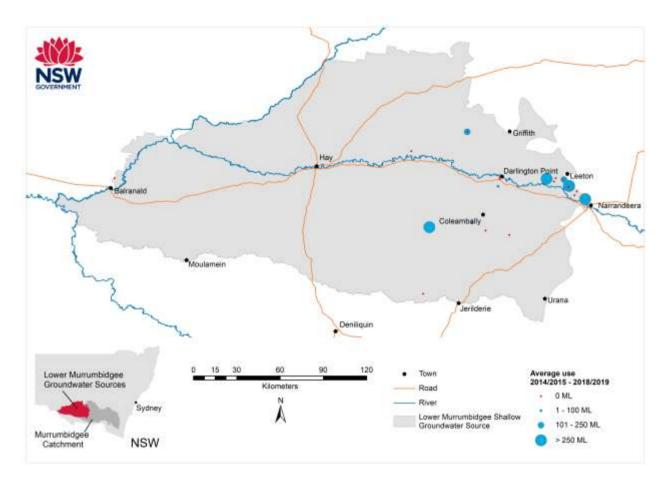






Figure 9: Lower Murrumbidgee Shallow Groundwater Source water supply bores and distribution of extraction



Lower Murrumbidgee groundwater sources - 2021



Figure 10: Lower Murrumbidgee groundwater sources monitoring bore sites

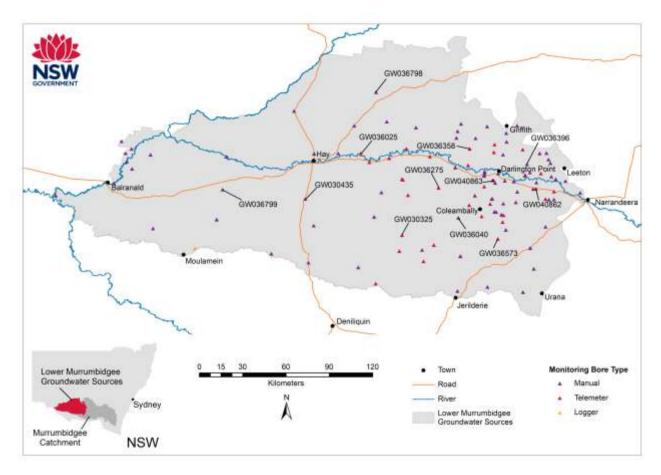


Figure 11: Hydrograph for monitoring bore GW040862

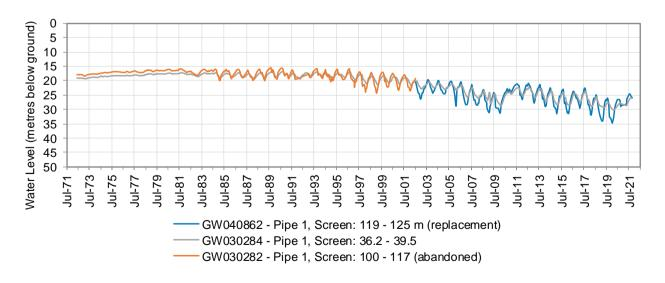






Figure 12: Hydrograph for monitoring bore GW036396

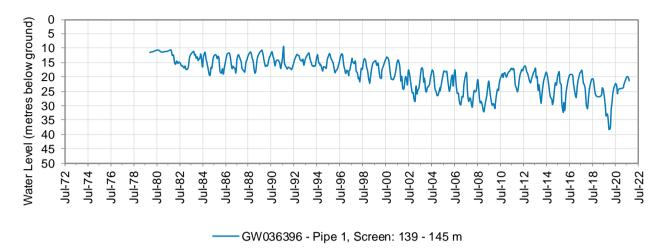


Figure 13: Hydrograph for monitoring bore GW040863

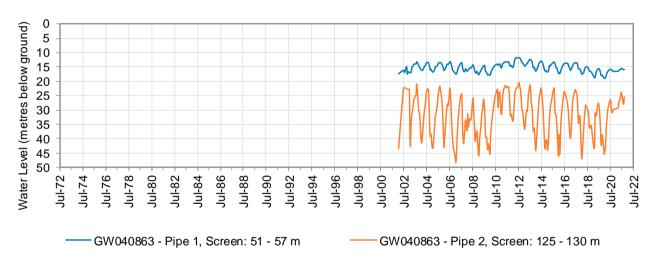


Figure 14: Hydrograph for monitoring bore GW036573

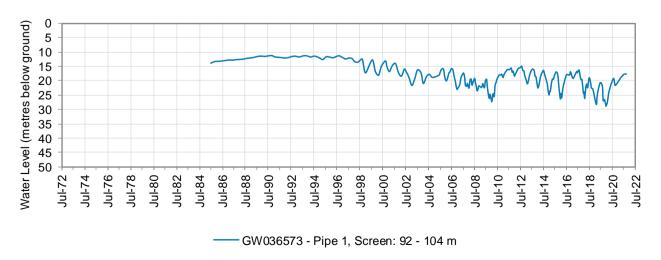






Figure 15: Hydrograph for monitoring bore GW036358

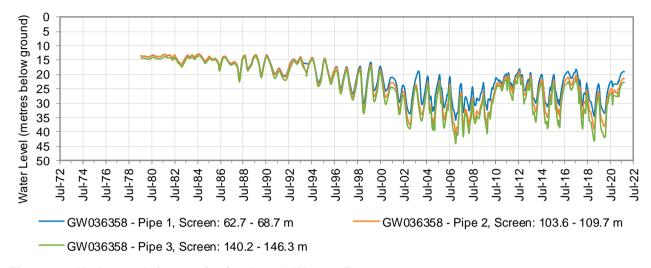


Figure 16: Hydrograph for monitoring bore GW036275

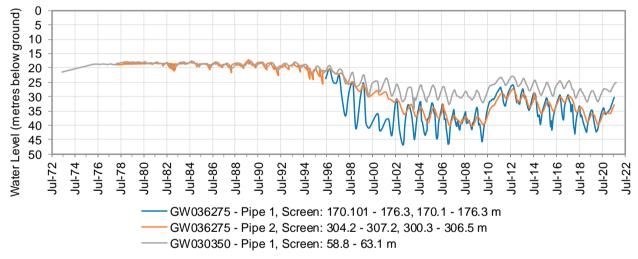


Figure 17: Hydrograph for monitoring bore GW036040

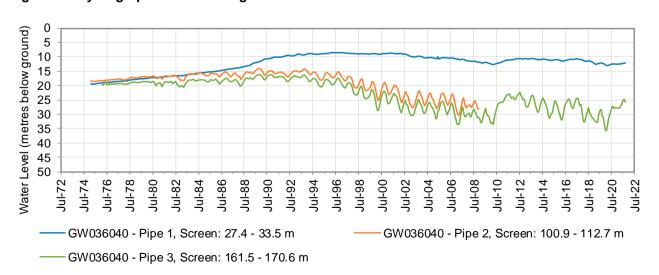






Figure 18: Hydrograph for monitoring bore GW030325

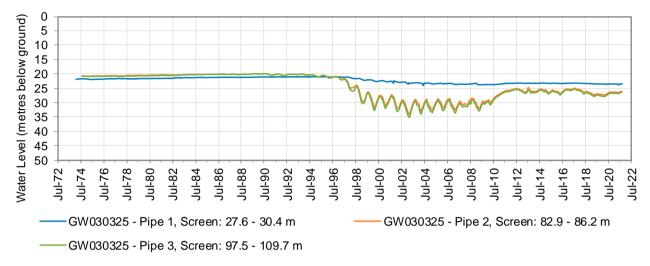


Figure 19: Hydrograph for monitoring bore GW036025

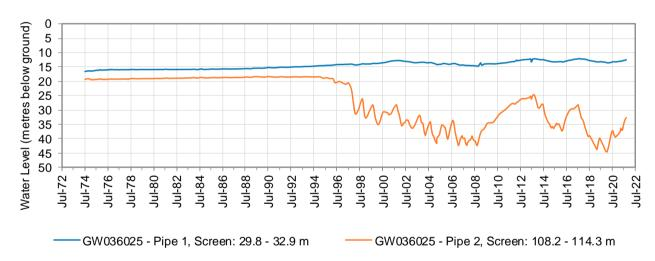


Figure 20: Hydrograph for monitoring bore GW036798







Figure 21: Hydrograph for monitoring bore GW030435

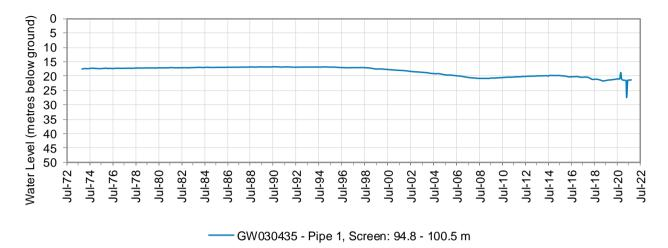
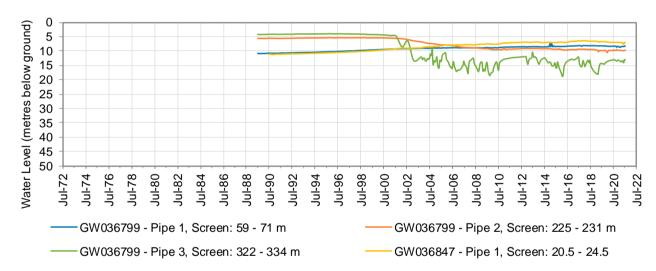


Figure 22: Hydrograph for monitoring bore GW036799



<sup>©</sup> State of New South Wales through Department of Planning, Industry and Environment 2021. The information contained in this publication is based on knowledge and understanding at the time of writing (December 2021). However, because of advances in knowledge, users should ensure that the information upon which they rely is up to date and to check the currency of the information with the appropriate departmental officer or the user's independent adviser.